PACIFIC TUNA TAGGING PROGRAMME – PHASE 2: WESTERN AND CENTRAL PACIFIC

Executive summary

This document proposes the creation of a Pacific Tuna Tagging Programme (PTTP) consisting of (i) the recently completed PNG Tuna Tagging Project (Phase 1); (ii) a new tagging project in the equatorial WCPO that is the main subject of this proposal (Phase 2); and (iii) a series of sub-regional or national projects implemented under the umbrella of the PTTP by national fisheries agencies in sub-tropical or temperate waters, and by the Inter-American Tropical Tuna Commission (IATTC) in the eastern tropical Pacific. The goal of the PTTP is to improve stock assessment and management of skipjack, yellowfin and bigeye tuna in the Pacific Ocean

The objectives of the Phase 2 project are (i) to obtain data that will contribute to, and reduce uncertainty in, WCPO tuna stock assessments; (ii) to obtain information on the rates of movement and mixing of tuna in the equatorial WCPO, between this region and other adjacent regions of the Pacific basin, and the impact of FADs on movement at all spatial scales; (iii) to obtain information on species-specific vertical habitat utilisation by tunas in the tropical WCPO, and the impacts of FADs on vertical behaviour; and (iv) to obtain information on local exploitation rates of tuna in various parts of the WCPO.

To achieve these objectives, the Phase 2 project will undertake conventional, archival and acoustic tagging of skipjack, yellowfin and bigeye tuna throughout the equatorial WCPO (10°N–10°S; 120°E–130°W). A chartered commercial pole-and-line vessel suitably modified for tagging will operate for 20 months primarily in the western part of this region (west of 180°). One or more chartered smaller vessels (possibly Pacific Island-based longliners) will undertake shorter cruises of 1–2 months in the central Pacific, targeting bigeye tuna by handlining on drifting fish aggregation devices (FADs) and oceanographic moorings. The feasibility of an eastern Pacific-based baitboat pole-and-line fishing in the central Pacific will also be investigated.

The implementation of measures to maximise the return of recaptured tags will be crucial to the success of Phase 2 and of the PTTP in general. Wide publicity, attractive rewards, lotteries, in-country tag-recovery officers and tag-seeding experiments will be conducted to achieve (and verify) high rates of tag reporting. Tag releases and returns will be processed and stored in an established database. Tag-return data will be cross-checked against other data sources (logsheet, vessel monitoring systems) to verify reported data and estimate missing data. Established and new methods will be used to analyse the data.

The PTTP will be jointly managed by the Western and Central Pacific Fisheries Commission (WCPFC) and the IATTC through the PTTP Steering Committee. The Phase 2 project in the WCPO will be implemented by the Secretariat of the Pacific Community Oceanic Fisheries Programme (SPC-OFP). A total budget for this Phase 2 project of USD 9.3 million is proposed. Contributions of USD 2.4 million have already been identified, leaving USD 6.8 million to be raised.

Table of Contents

1	Intro	oduction	1						
	1.1	Background	1						
	1.2	A new "Pacific Tuna Tagging Programme"							
2	Goa	oal and objectives							
3	Tag	release design	9						
	3.1	Tag types	9						
	3.2	Target species	10						
	3.3	Fishing methods and constraints	10						
	3.4	Areas of operation and fishing strategies	11						
	3.5	Timing	16						
	3.6	Conventional tag releases	17						
	3.6.	1 Target conventional tag releases by species	17						
	3.6.2	2 Spatial distribution	18						
	3.6.3	3 Size distribution	20						
	3.6.4	4 School type	21						
	3.7	Archival tag releases	21						
	3.8	Acoustic tag releases	21						
	3.9	Tag shedding and double tagging	22						
	3.10	Innovative tagging technologies	22						
4	Tag	Recoveries	24						
	4.1	In-country tag-recovery arrangements	24						
	4.2	Publicity	24						
	4.3	Tag rewards	24						
	4.4	Tag-reporting rates	24						
	4.4.	1 Tag-seeding experiments	25						
	4.4.2	2 "High reward" approach	25						
	4.4.3	3 Observer approach	25						
	4.4.4	4 Model-based approach	26						
5	Data	a processing and analysis	30						
	5.1 Processing of tag-release and recapture data								
	5.2	Data analysis	30						
	5.3	Design study	30						
6	Insti	itutional arrangements	32						
7	Bud	lget	33						

8	Refere	ences3	34
Ann	ex 1	Review of Previous Tagging Programmes	1

1 Introduction

1.1 Background

The tuna fishery in the western and central Pacific Ocean (WCPO) produces approximately half of the world's tuna and is of high economic importance to Pacific Island Countries and Territories. Throughout the WCPO, total annual catches of target tuna species (skipjack, yellowfin, bigeye and albacore tuna) are now over two million metric tonnes (mt). The fishery comprises a variety of fishing activities, the most important of which are the industrialscale purse seine, longline and pole-and-line fisheries. Large catches are also made by numerous small fishing vessels employing a variety of fishing methods in the Pacific Ocean waters of Philippines and Indonesia. While the overall fishery is distributed widely from about 40°N to 40°S, by far the majority of the catch occurs in equatorial waters between 10°N and 10°S, and west of 180° (Figure 1). In this region, catches are dominated by purse seiners (Figure 1), which catch mainly skipjack and yellowfin tuna, with a smaller catch of bigeye tuna (Figure 2). Purse seiners have two main operational modes - setting on freeswimming (or unassociated) schools of skipjack and medium-large yellowfin; and setting on schools associated with floating objects such as drifting logs and anchored or drifting fish aggregation devices (FADs). These associated sets tend to catch larger quantities of small, juvenile yellowfin and bigeye tuna. Longliners target adult bigeye and yellowfin tuna in this region and at higher latitudes.

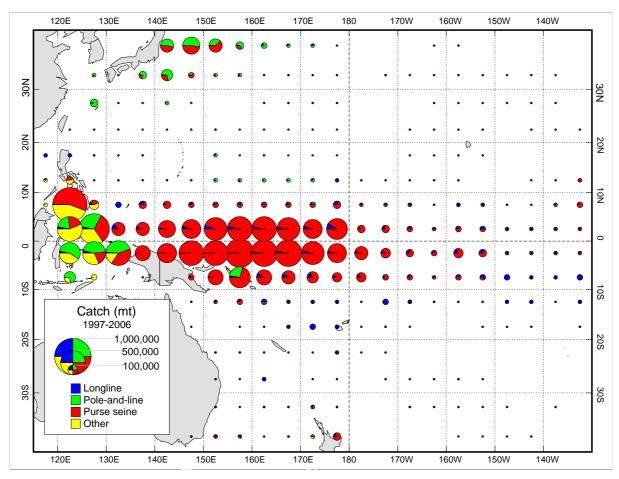


Figure 1. Total catch of tuna by gear in the WCPO, 1997–2006, in 10° cells.

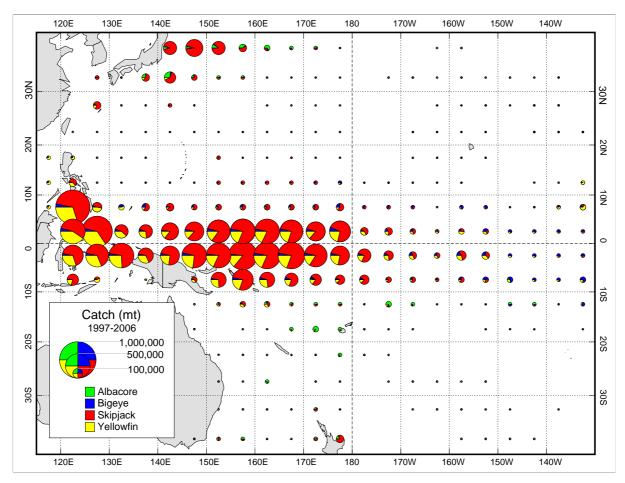


Figure 2. Total catch of tuna by species in the WCPO, 1997–2006, in 10° cells.

The rapid increase in catches of target tunas in the equatorial WCPO over recent decades (Figure 3) has increased the need for effective management strategies to be designed to ensure sustainable exploitation and conservation of these important resources. Regular assessments of the status of skipjack, yellowfin and bigeye tuna stocks¹ are undertaken by the Secretariat of the Pacific Community's Oceanic Fisheries Programme (SPC-OFP), on behalf of the Western and Central Pacific Fisheries Commission (WCPFC). While the current skipjack tuna harvest is considered sustainable, serious concerns regarding the status of yellowfin and bigeye tuna stocks, particularly in this equatorial region of the WCPO, are beginning to emerge.

The WCPFC Strategic Research Plan² outlines a strategy for obtaining the necessary scientific information to support management decision-making. It identifies four overall research and data collection priorities: (1) collection and validation of data from the fishery; (2) monitoring and assessment of the ecosystem; (3) monitoring and assessment of stocks; and (4) evaluation of management options. Fisheries independent information is critical for undertaking the latter two tasks with the necessary rigor. The Plan acknowledges the important role of tagging experiments as a method for collecting fishery-independent data for stock assessment and the evaluation of management options for highly migratory species:

¹ See the Scientific Committee meeting web pages, Stock Assessment Specialist Working Group section, on http://www.wcpfc.int

² http://www.wcpfc.int/pdf/Research Plan 2007 2011.pdf

"Tagging is an important tool for biological and behavioural studies of fish and has special importance in the assessment highly migratory fish stocks (HMS). Stock assessments for other types of fish (e. g. small pelagic and demersal species), benefit greatly from "fishery independent" survey data, which provide information on population size independent of data from the commercial fishery. Such survey data can potentially reduce the bias and uncertainty in the stock assessments. Unfortunately, routine scientific survey methods are not applicable to HMS because of the large geographical scales and resultant costs. Tagging studies on all scales are the closest approximation to fishery independent data currently available to support WCPFC management activities. Tagging studies provide information on rates and direction of movement, mortality, habitat utilisation, aggregation and vulnerability, all of which are directly used in the stock assessments."

Two successful large-scale tagging projects have been previously conducted by SPC in the WCPO. The Skipjack Survey and Assessment Programme (SSAP) was carried out in the late 1970s and early 1980s, and demonstrated for the first time the very large productivity and exploitation potential of skipjack tuna (Kearney 1983; Kleiber et al. 1987). The Regional Tuna Tagging Project (RTTP) was carried out in the early 1990s, providing an update of information on skipjack tuna as well as important new information on the dynamics of yellowfin and bigeye tuna (Kaltongga, 1998). Both projects produced a wealth of data that are still used in present-day assessments for these species. Final recapture rates of the SSAP and RTTP (4% and 12.5% respectively) are a simple but telling indication of increasing exploitation rates over time. More recently, sub-regional tagging projects have been conducted in Hawaii (by the University of Hawaii) and in the EPO (by IATTC). Further details of these projects and the data generated are provided in Annex 1.

Since the conclusion of the RTTP, catch and effort, particularly in the purse seine fishery, have continued to increase. The purse seine fishery has become more reliant on the large-scale deployment of drifting FADs, and in some areas, anchored FADs. FAD technology has developed rapidly, with many operators deploying acoustic sensors on the FADs, which they are able to interrogate remotely to estimate the quantities of tuna aggregated. These developments have greatly increased the efficiency of purse seining, increasing catches of skipjack and incidentally increasing catches of juvenile yellowfin and bigeye tuna as well. However, the extent of efficiency increase is difficult to quantify as there is little information available on the dynamics of tuna attraction and residence on FADs. The scientific and management problems associated with FADs are common to large-scale tuna fisheries in all ocean basins.

The need for a new regional tuna tagging project in the WCPO, and in the Pacific Ocean generally, in the light of these developments in the fishery has long been recognised. Successive meetings of the Standing Committee on Tuna and Billfish, and more recently the first two meetings of the WCPFC Scientific Committee (SC), have recommended that a new large-scale tagging project on all three species (but with particular attention to yellowfin and bigeye tuna) be carried out to reduce uncertainty in the assessments. Similar recommendations have been made by the IATTC's Working Group on Stock Assessment³ in respect of the eastern Pacific Ocean (EPO). Such a project would involve the large-scale tagging of skipjack, yellowfin and bigeye tuna throughout the area of operation of the major fisheries for these species in the WCPO (Figure 1). The goal of the project would be to improve stock assessment and management of skipjack, yellowfin and bigeye tuna through the provision of information on a range of biological processes, including medium- to large-scale movement,

-

³ See http://www.iattc.org/PDFFiles2/SAR-8-Meeting-report.pdf

fishing and natural mortality rates, growth, habitat ultilization, and the impact of FADs on population dynamics and vulnerability to fishing.

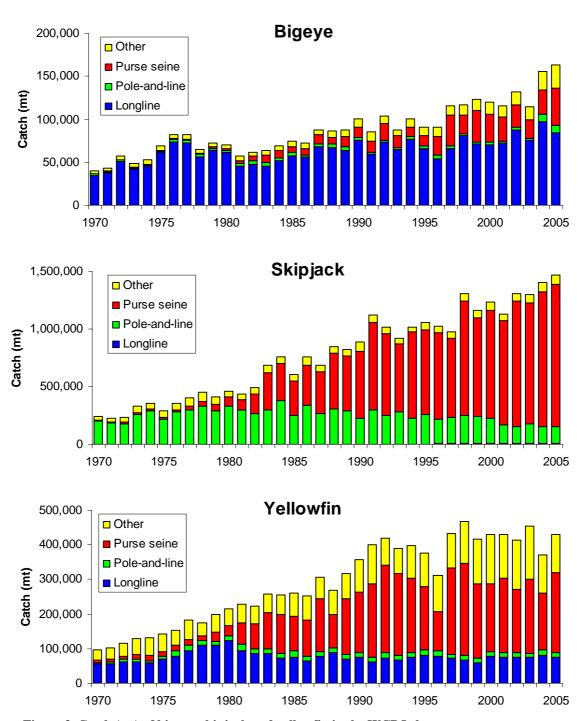


Figure 3. Catch (mt) of bigeye, skipjack and yellowfin in the WCPO, by gear type.

In order to better understand the dynamics of the WCPO tuna fishery, particularly the effects of large-scale FAD deployment on skipjack, yellowfin and bigeye tuna, the SPC, in partner-ship with the National Fisheries Authority (NFA) in Papua New Guinea (PNG) conducted a tagging project in PNG national waters from mid-2006 to mid-2007 (see Annex 1 for further details). The purpose of this project was to provide critical information on the impact of

FADs on tuna population dynamics and vulnerability to purse seining, and to improve estimates of population parameters required for regional stock assessments.

1.2 A new "Pacific Tuna Tagging Programme"

The vision that is articulated in this proposal is that of a Pacific Tuna Tagging Programme (PTTP). The PTTP would consist of a series of regional, sub-regional or national projects. The PNG project would constitute Phase 1 of the PTTP. The main body of funded activity presented in this proposal is for a regional project focused on the equatorial WCPO. This is referred to as Phase 2 of the PTTP. While not part of the funding package that is developed here, the proposal strongly encourages other national or sub-regional projects to affiliate with the PTTP. In order to meet certain Pacific-wide objectives, a closely-coordinated sub-regional project in the EPO is an essential component of the PTTP.

The WCPFC has strongly supported the Phase 2 project, and has established a Steering Committee to, *inter alia*, "develop a project proposal for the Phase 2 extension of the SPC/PNG tagging project to other areas of the WCPFC and develop a long-term plan for a tagging project in the Pacific Ocean". The current proposal has been developed by the Steering Committee for use in attracting the necessary funding support for Phase 2 and to guide further planning and implementation. The proposal also creates an umbrella, the PTTP, under which collaborative Pacific-wide tagging can be coordinated and implemented to achieve common objectives.

2 Goal and objectives

The goal of the Pacific Tuna Tagging Programme is to improve stock assessment and management of skipjack, yellowfin and bigeye tuna in the Pacific Ocean.

The specific objectives of Phase 2 are:

- 1. To obtain data that will contribute to, and reduce uncertainty in, WCPO tuna stock assessments. Conventional tagging data are an important component of tuna stock assessments, providing quasi-fishery-independent information on various biological and fishery processes, such as exploitation rates, natural mortality, movements and growth rates, and their spatial and temporal variability.
- 2. To obtain information on the rates of movement and mixing of tuna in the equatorial WCPO, between this region and other adjacent regions of the Pacific basin, and the impact of FADs on movement at all spatial scales. This information is important for understanding the relationship of tuna stocks in the tropical WCPO with those in the sub-tropical WCPO and the EPO. Movement rates are particularly important for assessing the potential for interaction between fisheries operating in different areas. The comparison of tagged fish movements from areas of high FAD density with tagged fish movements from the same areas in the early 1990s (before extensive FAD deployment) will provide important new information on the meso- to large-scale effects on tuna movement of high-density FAD arrays.
- 3. To obtain information on species-specific vertical habitat utilisation by tunas in the tropical WCPO, and the impacts of FADs on vertical behaviour. Vertical habitat utilisation plays a large role in determining vulnerability to all major gear types operating in the fishery. This objective seeks to characterise the effect of FADs (anchored and drifting) and other possible impactors (e.g., seamounts) on tropical tuna vertical behaviour and habitat utilisation. This information will allow better estimation of abundance indices and standardised effort for the main fisheries and possibly contribute directly to the design of management measures for FAD fishing.
- 4. **To obtain information on local exploitation rates of tuna in various parts of the WCPO.** Knowledge of local exploitation rates is important for understanding the impact of fishing at more local scales. In particular, it allows estimation of the extent to which current catch levels may reduce the standing stock of tuna and the catch-per-unit-effort of the fisheries, a phenomenon commonly know as "local depletion".

Objectives, activities, outputs, outcomes and assumptions are summarised in a logical framework format in Table 1. Examples of specific management questions or issues that will be addressed by the project are given in Table 2.

Table 1. Logical framework table – objectives, activities, outputs, outcomes and assumptions.

Goal: To improve stock assessment and management of skipjack, yellowfin and bigeye tuna in the Pacific Ocean **Objectives Activities Outputs Outcomes Assumptions** 1. To obtain data that will Conventional tuna tagging; Conventional tag release and More accurate & precise Suitable tagging vessel(s) can tag recovery; tag seeding, recapture data and estimates be chartered; contribute to, and reduce estimates of stock status, uncertainty in, WCPO tuna data analysis & modeling of tag-reporting rates prorecent fishing impacts; Fishing success is similar to stock assessments vided for stock assessment assessment of management previous large-scale tagging models; estimates of growth alternatives based on improjects: rates and their regional proved scientific information variability & Governments Industry cooperate in the return of 2. To obtain information on Conventional tuna tagging; Estimates of movement rates tags; Appropriate, science-based the rates of movement and archival & acoustic tagging; assumptions relating to stock and the impacts of FADs on Regional/national observer mixing of tuna in the equatotag recovery; data analysis & movement structure incorporated into programmes can be used to rial WCPO, between this modeling stock assessment; conduct tag seeding on purse region and other adjacent seiners; regions of the Pacific basin, Archival & acoustic tags and the impact of FADs on movement at all spatial scales perform to specifications; Regional and national tuna 3. To obtain information on Archival & acoustic tagging Species-specific depth Improved purse seine and fisheries management auof all three species associated longline CPUE standardisaspecies-specific vertical distributions for FAD and thorities take appropriate habitat utilisation by tunas in with anchored & drifting non-FAD associated tunas; tion; science-based manageactions on the basis of new the tropical WCPO, and the FADs, and in other school ambient temperature impacts ment plans for FADs; iminformation impacts of FADs on vertical types; tag recovery; data on depth distribution; ontoproved parameterisation of behaviour analysis & modeling genic changes in depth habitat preferences for use in distribution stock assessment models 4. To obtain information on Conventional tuna tagging; Conventional tag release & Improved science-based plans for management of tuna local exploitation rates of tag recovery; tag seeding; recapture data, estimates of tag-reporting rates provided fisheries at the national level tuna in various parts of the data analysis & modeling **WCPO** for fine-scale spatial models (such as SEAPODYM): estimates of local exploitation rates, levels of local depletion, fishery impacts

Table 2. Overview of important management issues addressed by proposal.

Management issue	Current scientific resources	The role of fishery independent tagging data in resolving issue	Relevant WCPFC Convention text
1. What are current exploitation rates across the WCPO and what is the likelihood that they are sustainable?	The only source of independent data is from the early 1990's and consequently current estimates of exploitation rate assume that the relationship between this independent data and fisheries catch data remain unchanged. Preliminary information from Phase 1 (PNG EEZ) of this project indicates that this assumption is not justified.	Tagging data will be used to estimate exploitation rates for each species at the WCPO and within management zones. This information is critical for the Scientific Committee (SC) to determine whether current levels of fishing are likely to lead to significant population decline.	The collection of tagging data will be integral to the WCPFC achieving the following management measures and performance indicators.
2. Are anomalies in regional growth detected in current stock assessment models statistical artifacts or evidence of regional differences in population dynamics?	Earlier tagging data did not detect this difference and consequently can provide only marginal input into identifying regional differences. Some age-growth data from fish otoliths but does not provide the precision to address this question.	Tagging data will be used to estimate regional age growth functions jointly with existing and future agegrowth data from fish otoliths. This information is critical for the SC to determine importance of regional differences and provide advice for regional specific management.	5. Conservation and Management measures that support long-term sustainability & optimum utilisation of highly migratory fish stocks in the Convention Area are adopted on the basis of the best scientific information available (Articles 5a,b,g,h, 12.1 and 12.2).
3. Has the extensive deployment of FADs since the 1990's altered age specific fishing and natural mortalities?	The earlier 1990's tagging data was collected when FAD deployment was minor in comparison to current deployment rates. No other WCPO fishery independent data exists to estimate these rates. Consequently current estimates of age specific fishing & natural mortality assume that the relationship between this independent data and fisheries catch data remain unchanged. The expansion of the purse seine fleets that target FADs and smaller sized individuals caught with this method since this data was collected indicates that this assumption is unlikely to be justified.	Tagging data will provide estimates of growth, age specific fishing and natural mortality for input into stock assessment models. When used jointly with the data from the 1990s and the catch data, the precision in stock assessment will substantially improved in addition to the ability to include FAD effects. This will provide necessary information to the SC and regional authorities for developing FAD policies.	 P.I. The information, advice and recommendations to the Commission by the SC in accordance with the research plan recommended to the Commission constitute the best scientific information available (Article 12.2a). 7. Impacts on target stocks, non-target ssoecies and species belonging to the same
4. Are the current management zones defined for WCPO stock assessments valid given the expansion of FAD based fishing and environmental change?	Estimated movement between management zones in current stock assessments is independently informed only by the earlier tagging data which was collected prior to the rapid expansion in FAD deployment. Research from other oceans indicates that FADs alter localised behaviour. Unknown if increased FAD density has alter larger scale behaviour & no WCPO information available.	Data on movement patterns provided by a well-designed, WCPO wide tagging programme will provide a basis for determining the current stock structure of all species tagged. This information is critical for the SC to determine importance of regional differences and provide advice for regional specific management.	ecosystem or dependent upon or associated with target species managed effectively by the Commission (Article 5 a and d). PI. The capability of the SC to assess the impacts of fishing, other human activities and environmental factors on target stocks, non-target species
5. Has the extensive deployment of FADs created sink zones for tuna stocks?	Qualitative information available that demonstrates altered behaviour around FADs in EPO and Indian Ocean that potentially increases individual susceptibility. Unknown if this applies at a population/stock level. Some WCPO information will be available for PNG (Phase 1). However this data will require expansion to allow generality to be drawn over the WCPO regions.	Tagging data will provide the information necessary to determine the movement patterns and residency of fish at FADs and to examine the interactions between FADs. This will provide necessary information to the SC and regional authorities for developing FAD policies (e.g. value of time based closures).	and species belonging to the same ecosystem or dependent upon or associated with target species (Article 5d).

3 Tag release design

3.1 Tag types

Three general tag types will be used to address project objectives: conventional plastic dart tags, and internally-implanted data archiving and acoustic transmitting tags. Large quantities of conventional tags will be needed to provide meaningful levels of data to estimate horizontal movement, fishing mortality, natural mortality and growth rates (objectives 1, 2 and 4). Tags, which may be different sizes according to the sizes of tuna being tagged, are implanted in the dorsal musculature using stainless steel applicators. The tags⁴ bear a legend including a unique serial number, project identification and contact details.

Internally-placed depth- and temperature-sensing archival tags⁵ of different sizes will be used on all three tuna species to better characterise vertical habitat utilisation by region and changes in behaviour and vulnerability caused by association with FADs, floating objects and seamounts (objective 3). Light-sensing archival tags also provide estimates of daily geolocation, usually with an accuracy of two degrees of latitude and one degree of longitude or better (Schaefer and Fuller 2002). Such information will contribute to the understanding of meso- to large-scale mixing rates and regional fidelity (objective 2). Archival tag data may also be analysed concurrently with conventional tag and other data in spatially-structured models to estimate mortality rates and other population processes (objectives 1 and 4).

Light-based geolocation by archival tags is not sufficiently accurate to determine with certainty if a tuna is "on" a FAD or some other type of association. Tagging using depthsensing acoustic tags in conjunction with FAD or seamount equipped receivers⁶ of limited range (receivers record both the presence of a tagged tuna and its depth distribution whilst in range of the receiver) can provide finer-scale geolocation and depth distribution data when the tagged tuna is known to be associated with a FAD. Such tagging in association with anchored FADs has been successfully trialed in Hawaii (Dagorn et al. 2006) and during the Phase 1 PNG project. During Phase 2, acoustic tagging of tuna associated with drifting FADs will be incorporated into the tag-release strategy through the double tagging of tuna with an archival and an acoustic tag. Such drifting FADs will be deployed from and their position remotely monitored by the tagging vessel. Double tagging will allow confirmed periods of FAD association to be identified in the archival tag depth and geolocation data should the tag be recaptured and returned. Sonic tagging will contribute to objective 3. In combination, the archival and sonic tagging will also provide useful information on short-term spatial mixing of tagged fish; such information will assist in determining appropriate spatial and temporal scales for the conventional tagging analyses, and in particular the framing of structural assumptions regarding short-term postrelease mixing.

9

⁴ See http://www.hallprint.com/1327/1354.html

⁵ See http://www.lotek.com/ltd.htm, http://www.wildlifecomputers.com/Products.aspx?ID=34

⁶ See http://www.vemco.com/

External pop-up satellite-transmitting archival (PAT) tags are useful to monitor largescale movements of fish where the likelihood of recapture is low as is usually the case for large billfish and some shark species. Due to their high individual cost and the generally high recapture rates anticipated for archival tags, we do not plan to utilise PAT tags to any great extent in this project. However, we will consider requests from researchers who wish to supply such tags for deployment on an opportunistic basis (see also section 3.10).

3.2 Target species

Skipjack, yellowfin and bigeye tuna will be the species targeted during the Phase 2 project. Because of their different spatial distribution to the tropical tunas, albacore will not be a target species of Phase 2⁷. The three species of tropical tunas will be accorded approximately equal priority; however, operationally it is known on the basis of previous experience that special arrangements will be required to tag bigeye tuna in significant numbers throughout the area of interest.

3.3 Fishing methods and constraints

Pole-and-line is the method of choice for large-scale tagging programmes because of its ability to supply large quantities of tuna in good condition for tagging. In the western tropical Pacific, Japanese-style live bait pole-and-line vessels are a proven tagging platform, and remain the only viable option consistently capable of tagging several hundred tuna per day in good condition. A medium-sized pole-and-line vessel is therefore proposed as the primary tag release platform for Phase 2. The SSAP used two pole-and-line vessels of 200–250 GRT which proved to be adequate in range and autonomy to operate throughout the WCPO. The RTTP chartered a 173 GRT pole-and-line vessel of similar design, which operated from the Philippines to Kiribati, and was generally adequate to meet project objectives, but was somewhat restricted from operating in some of the more remote areas.

The proposed Phase 2 project will require a Japanese-style pole-and-line vessel of around 200 GRT capable of extended movements between EEZs and high-seas pockets. It is assumed that the vessel will have adequate fuel, provisions and accommodation suitable for extended voyages. The limiting factor for operational range with these vessels will be bait tank and drinking water capacity, both of which will need to carefully stipulated in the charter tender. A reverse osmosis desalinator should be required and at least eight efficient bait tanks of around 100 m³ total capacity.

While pole-and-line fishing is clearly the only option for large-scale tuna tagging in the WCPO, there are a number of limitations that need to be considered in the design of the tag-release programme. First, and as noted above, pole-and-line fishing requires access to good supplies of live bait. The hardiest of western tropical Pacific baitfish species, notably stolephorid anchovies, can survive up to only one week in bait tanks when carefully handled. This is in contrast to the more robust engraulid anchovies used as tuna baitfish in other areas such as the EPO and off Japan. Therefore, the range of pole-and-line fishing in the western tropical Pacific is effectively restricted to areas that are within three or

⁷ Tagging of South Pacific albacore is however scheduled as part of SPC-OFP's new European Commission EDF9-funded project, SCIFISH, which will commence in 2008.

four days steaming from viable bait grounds. Secondly, pole-and-line fishing is relatively inefficient in capturing bigeye, compared to skipjack and yellowfin. While some quantities of small bigeye can normally be captured and tagged using pole-and-line, the maximum proportion that can reasonably be expected in a large-scale tag release programme is about 5–10% of the total. Occasionally, larger numbers can be caught, but it is unpredictable⁸. Thirdly, while pole-and-line fishing captures skipjack of approximately the same size distribution as taken by the dominant fishing method (purse seine), only smaller juvenile yellowfin and bigeye (<70 cm) are generally vulnerable to pole-and-line. By contrast, purse seine captures both species not only of this smaller size, but also in considerable numbers at larger size. Longline captures both species almost exclusively >80 cm. These restrictions relating to pole-and-line fishing all require careful consideration in the design of pole-and-line-based tagging operations.

3.4 Areas of operation and fishing strategies

The area of interest to the Phase 2 project is determined primarily by the distribution of WCPO stocks and the distribution of catches. Catches are highly concentrated in the equatorial zone (10°N–10°S) across the Pacific (Figure 4). In the WCPO, 85% of the total skipjack catch, 82% of the yellowfin catch and 53% of the bigeye catch is taken in the equatorial zone to the west of 180°. While tagging tropical tunas in sub-tropical and temperate areas in order to gain information, particularly on seasonal movements, from throughout the ranges of the stocks is important (and is addressed in the overall PTTP tag-release strategy – see below), it is of lower priority than tagging in the equatorial areas where the fishery in concentrated. It is therefore not intended that the principal tagging vessel operate in these areas.

As noted earlier, the requirement that viable bait grounds are accessible constrains the area of pole-and-line-based tagging operations. Comprehensive baitfish survey data collected during the SSAP and similar data collected during the RTTP were examined to estimate the geographic area of effective operation of a pole-and-line tagging vessel within the overall area of interest. The analysis incorporated information on historical tuna baitfish CPUE, the number of productive bait grounds per sub-region, species composition/hardiness, seasonality and accessibility to a research vessel. The mapped operational areas show that wide coverage of the area west of 180° is possible, but the area to the east and the high-seas pocket between Solomon Islands-PNG and Nauru-Kiribati-Tuvalu pose considerable difficulties (Figure 5). Tagging in these areas would involve trading off fishing and tagging time for steaming time from bait grounds. The possibility of purchasing milkfish (*Chanos chanos*), a hardy bait species, from an aquaculture facility in Tarawa, Kiribati (as was done during the RTTP), might allow the latter high-seas pocket to be more efficiently accessed; this is an option that should be investigated.

Taking account of the above, we believe that it is necessary to adopt the following strategy for tag releases in the PTTP:

1. The main pole-and-line tagging vessel should focus its operations in a core area (orange coloured area in Figure 4) comprising the equatorial zone (10°N–10°S) ex-

_

⁸ An exception is the seasonal aggregations of bigeye tuna that occur in the northwestern Coral Sea.

- tending from Indonesia and Philippines in the west to approximately 180°. This area covers a large proportion (>80%) of the WCPO skipjack and yellowfin catch, >50% of the bigeye catch and has suitable bait grounds that would allow wide-coverage pole-and-line operations.
- 2. A secondary operational area to the east (to approximately 130°W light blue coloured area in Figure 4) will also be fished. This area is of interest mainly in respect of targeting bigeye tuna, as it straddles the WCPFC and IATTC regions, abuts a major longline fishing ground for bigeye and approaches the area of the EPO where purse seiners target skipjack and capture significant quantities of bigeye in FAD sets. It is envisaged that tagging in this area would be a collaborative exercise with the IATTC. Because of the difficulty in reliably catching live bait, tagging would be conducted by one or more vessels primarily handline and rod & reel fishing with dead bait and weighted jigs on drifting FADs and oceanographic moorings. Pacific Island-based longline vessels 20–30 m length may be suitable platforms for this type of tagging. Bigeye tuna would be targeted and skipjack and yellowfin tagged opportunistically. It may also be possible for an EPO-based baitboat to carry live bait (engraulid anchovies) into this area for pole-and-line fishing. These methods have proven effective for tagging bigeye tuna in the EPO, but are untested in the central Pacific. We therefore envisage that one or more pilot expeditions would be undertaken early in the project to test the feasibility of this approach.
- 3. Sub-regional tagging projects outside of the core area described above and undertaken by other agencies would be encouraged. Such projects would ideally be undertaken during the same time period as the equatorial tag-release operation, use the same types of tags bearing the same legend, use the same fish handling and tagging methods and be fully integrated into the overall tag recovery mechanisms of the regional project. Also, and most importantly, the data resulting from these sub-regional projects should be fully integrated with data from the regional project to enable comprehensive analysis and reporting under appropriate collaborative agreements. The costs of such sub-regional projects are not funded in this proposal (although costs of tag rewards could likely be met from the Phase 2 project), but would be contributed in-kind by the agencies undertaking the projects. While there are no firm commitments to such projects at this stage, the following is a list of sub-regional projects that would make valuable contributions to the overall PTTP:
 - (i) **Japan** The National Research Institute of Far Seas Fisheries has in the past conducted tagging operations in the temperate and sub-tropical North Pacific utilizing prefectural high-school training pole-and-line vessels. A dedicated Japanese tag-release programme in this region, synchronised and coordinated with the Phase 2 project, would allow an extension of the spatial coverage of tag releases of all three species to be achieved. Japanese commercial pole-and-line vessels, carrying engraulid anchovies in temperature-controlled bait tanks, routinely operate over extended periods in tropical waters as far east as the Line Islands of Kiribati (~150°W). The charter of such a vessel for tagging could potentially enhance coverage of the PTTP in the central equatorial Pacific.
 - (ii) **Hawaii/central North Pacific** The Hawaiian domestic pole-and-line fishery includes one vessel of modern steel construction that could be a useful tagging

platform to operate in the vicinity of Hawaii and south to the Line Islands (Kiribati) area of the central Pacific. Tagging operations were not conducted in this area during the SSAP or RTTP due to the distance from viable bait grounds. However, the area can be highly productive for tropical tuna, particularly during *El Niño* conditions, and is also an important longline fishing area targeting bigeye. A sub-regional project utilising a Hawaii-based vessel carrying live milkfish to support tagging would extend the spatial coverage of tag releases in the central north and equatorial Pacific areas. Offshore handline vessels with proven autonomy and range could also be used to support archival tagging on drifting FADs and moored weather buoys.

- (iii) Coral Sea Large aggregations of medium to large-sized bigeye and yellowfin form in the Coral Sea off eastern Australia during October to December that are highly vulnerable to simple hook and line gear. The RTTP exploited these aggregations, which enabled significant numbers of bigeye and yellowfin tuna in size classes normally not available to pole-and-line gear (80–125 cm) to be tagged (Hampton and Gunn 1998). The aggregations were successfully chummed and fished with locally purchased frozen pilchards and mackerel from tagging stations located below the normal poling stations close to water level. This suggests that these aggregations could be efficiently tagged using chartered Australian longline or handline vessels of around 20–30 meters length. The specialised capture and tagging techniques developed during the RTTP could be applied to increase tag releases of bigeye and yellowfin from these larger size classes.
- (iv) **Philippines** The extensive handline fishery that targets larger yellowfin and bigeye in the Moro Gulf and Celebes Sea could be utilised to deploy conventional and archival tags in medium and large-sized tuna that are difficult to access by other means. Government personnel familiar with tagging studies are available through experience gained during the RTTP and the collaborative Philippines Tuna Research Project that existed during the early 1990s. This option is attractive due to the importance of this region to overall fishing mortality of yellowfin and bigeye and the relatively low cost of operation.
- (v) Indonesia Indonesia has the largest domestic pole-and-line fishery within the proposed study area, consisting of small, locally-built vessels that target skip-jack on anchored FADs. The RTTP conducted successful tagging cruises throughout eastern Indonesia. The area has productive bait grounds as well as commercial live bait suppliers for their domestic fishery. The Indonesian Government has conducted domestic tuna tagging projects and is currently in collaboration with CSIRO (Australia) to conduct tuna tagging with domestic vessels in the eastern Indian Ocean. A locally-based pole-and-line charter in eastern Indonesia would considerably augment and coordinate with the activities of the regional tagging vessel.
- (vi) **Eastern Pacific Ocean** The EPO has a large purse seine fishery, a part of which targets skipjack and bigeye tuna associated with drifting FADs in equatorial waters. In recent years, the IATTC conducted a series of successful tagging cruises utilising a chartered EPO-based baitboat tagging considerable numbers

of bigeye, skipjack and yellowfin tunas with both conventional and archival tags. Additional tagging cruises in this region contemporaneous with WCPO tagging activities would allow a Pacific-wide scope to the PTTP to be achieved.

A graphical summary of the overall potential operational area of the PTTP is shown in Figure 6.

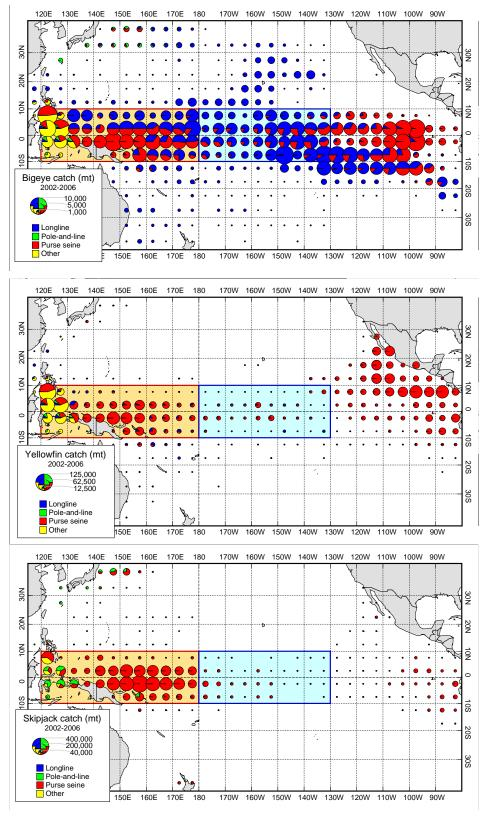


Figure 4. Distributions of bigeye, skipjack and yellowfin tuna catch superimposed on the proposed western (core) and central Pacific (secondary) tagging areas.

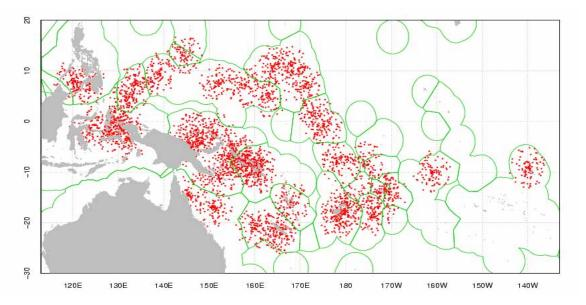


Figure 5. Potential range of pole-and-line tagging operations from known bait grounds.

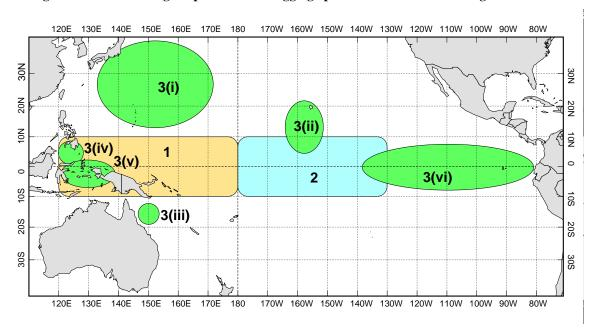


Figure 6. Potential operational area of the Pacific Tuna Tagging Programme. Orange: core operations of the main pole-and-line tagging vessel; light blue: secondary operational area (targeting bigeye) utilising handline operations with deep jigging techniques and dead bait; green: potential sub-regional tagging projects. Areas are numbered as referred to in the text.

3.5 Timing

The total duration of field activities in the equatorial WCPO foreseen in this proposal is two years, broken into two ten-month charter periods for the principal chartered pole-and-line vessel. Various follow-up activities related to tag recovery, analysis and reporting would be expected to continue for at least a further three years following the completion of fieldwork. A detailed calendar of activities is provided in Table 3.

The exact timing of tag-release activities depends on the availability of funding and the charter of suitable vessels. It is expected that significant funding provided by the European Commission via a new project to be implemented by SPC will be available in early 2008. On this basis, it is possible that field activities could commence as early as mid-2008, following the completion of staff recruitment, tendering and other administrative/logistical arrangements. However, there is some flexibility to this arrangement, particularly in relation to synchronising tag releases in the equatorial WCPO with other sub-regional tag-release activities.

3.6 Conventional tag releases

In designing a tag-release programme, it is of course necessary for budgeting and planning purposes to have an idea of the total number of fish to tag. However, from an experimental design point of view, it is more the number of tag returns and their distribution across various strata that determine the statistical properties of the estimates derived from the data. All other things being equal, more tags would need to be released in a lightly-exploited fishery to achieve the same results in terms of statistical precision of parameter estimates than in a heavily-exploited fishery. The number of tags returned is also determined by the reporting rates of the various fisheries recapturing the tags. Consideration in the experimental design and programme budgeting must therefore be given to both maximizing tag-report rates and estimating the achieved rates of reporting for the major fisheries recapturing the tags (see section 4).

The numbers of tag releases and recoveries required to achieve certain levels of precision in parameter estimates is sometimes determined by simulation studies, in which of assumptions are made concerning the values of the population parameters to be estimated and the statistical properties of the estimators (e.g., Bills and Sibert 1997). Such studies cannot provide concrete quantitive guidance on experimental design but may give general guidance on the achievability of the objectives subject to various design parameters and the analytical methods that are planned to be used. Such a study has not yet been carried out, but is planned during the first part of year 1 (see section 5.3). In the meantime, provisional tag release targets and general stratification guidelines have been established based on the objectives of the project, previous experience, logistical constraints and expected tag-return rates.

3.6.1 Target conventional tag releases by species

As noted earlier, the project objectives target three species – skipjack, yellowfin and bigeye tuna – with approximately equal priority. While skipjack is not a species of current management concern, it is beneficial to accord equal priority to tagging skipjack with all tag types for the following reasons:

- Skipjack is the dominant species in the WCPO purse seine catch, and understanding its dynamics is vital to understanding the behaviour of the fishery;
- Lower tag-return rates of skipjack compared to yellowfin and bigeye are expected, therefore larger release numbers are required to achieve the same number of returns;

- The skipjack stock assessment is more reliant on tagging data than the yellowfin and bigeye assessments; and
- Changes in skipjack distribution and abundance may well be sensitive indicators of ecosystem state (Sibert et al. 2006).

In any case, it is known from previous experience that skipjack will dominate the species composition of tuna caught by pole-and-line in most if not all areas. Typical species composition in commercial pole-and-line catches is ~95% skipjack, ~5% yellowfin and <1% bigeye. This was also the approximate species composition of the ~150,000 tuna released during the SSAP, when no particular attempt was made to favour any particular species. However, during the RTTP, specific attempts were made to increase the proportions of yellowfin and bigeye tagged, mainly through limiting fishing/tagging on pure skipjack schools and concentrating on floating object and seamount associations when available. This resulted in a species composition of tag releases of ~67% skipjack, 27% yellowfin and ~6% bigeye. While this strategy probably reduced the total amount of tuna that could have been tagged (although the total number tagged was similar to the SSAP), it increased the numbers of yellowfin and bigeye tagged while still enabling sufficient numbers of tagged skipjack to be achieved.

Given the increases in exploitation rates that have occurred since the early 1990s, it is likely that somewhat fewer tuna than released in the RTTP would need to be conventionally tagged to generate a similar number of total recaptures (~18,000). Our provisional target for conventional tag releases in Phase 2 is 100,000 tuna, which we would expect to generate on the order of 20,000 tag returns (and possibly more depending on the success of tag recovery efforts). The approximate species composition targeted is skipjack ~60%, yellowfin ~30% and bigeye ~10%. This ideal species mix is certainly achievable with respect to skipjack and yellowfin (as demonstrated in the Phase 1 PNG tagging), but is a challenging target in respect of bigeye. There are several operational strategies that can be employed to maximise the numbers of bigeye and yellowfin tagged:

- Priority will be given to tagging schools associated with floating objects (FADs, logs, etc), which tend to result in larger percentages of bigeye tuna in particular;
- The proportion of bigeye and yellowfin in purse seine associated sets tends to increase markedly east of 180° (Figure 7). Special efforts will therefore be made to operate in the eastern part of the core equatorial area, and in the central Pacific area using FADs deployed by the tagging vessel(s); and
- Tagging schools with a high percentage of skipjack will be subject to an appropriate per-school limit, so as to minimise live bait consumption and time spent in situations unlikely to yield significant numbers of tagged bigeye or yellowfin.

3.6.2 Spatial distribution

As is always the case with tuna tagging projects, the spatial distribution of releases that is achieved will depend to a large extent on the prevailing fishing conditions at the time. However, the overall tag-release strategy will be to distribute tag releases of the three species as widely as possible throughout the equatorial WCPO, hopefully supplemented by tag releases in other areas by cooperating sub-regional projects. As noted above, some

preference will be given to areas in which larger numbers of bigeye and yellowfin can be released, should such areas be located.

Widely distributing tag releases enhances the mixing of the overall tagged population with the general population. This is an important design consideration, as it maximises the numbers of returns that can be used in tag-attrition and similar models⁹. A wide distribution of tag releases is also required to meet objectives 2 and 4, which have a clear spatial context. One operational method that can be employed to promote mixing of tagged fish is to remove the drifting FAD or other floating object from the water after tagging has been completed on that aggregation. Sudden removal of the FAD and departure of the vessel leaves the tagged fish in an unassociated state, which may encourage short-term movement/mixing and reduce the likelihood of short-term recapture by the purse seine fishery. Instances where this procedure is used would of course need to be carefully recorded and distinguished in analyses aimed at estimating the impact of FADs on processes such as horizontal and vertical movements.

Table 3. Approximate calendar of activities and milestones. Each X denotes one year quarter.

Activity/milestone	2008	2009	2010	2011	2012
Staff recruitment	XX	XX			
Design study	XXXX				
Equipment purchase	XX				
Charter arrangements finalised	XX				
Tag recovery arrangements in place	XXXX	XXXX	XXXX	XXXX	XXXX
In-house data processing arrangements in place	XXXX	XXXX	XXXX	XXXX	XXXX
Tagging in core equatorial area	XX	XXXX	XX		
Cruises in secondary equatorial area	Х	ХХ	X		
Tag returns received and processed	XX	XXXX	XXXX	XXXX	XXXX
Tagging data incorporated into annual assessments		X	X	X	X
Data analysis and modeling		XXXX	XXXX	XXXX	XXXX
Interim reports (SC)	Х	Х	Х	Х	X

-

⁹ Short-term recaptures frequently need to be removed from the analysis (or their effect diminished by additional parameterisation) as the initial probability of capture may differ considerably from that of the untagged population. Differential capture probabilities may occur because of either non-random spatial distributions of tags or fishing effort. The extent to which an allowance for mixing is required depends on the spatial structure of the model being used – weaker assumptions are required for models having a finer spatial structure as mixing will occur faster over a smaller area provided that movement rates are non-zero.

Scientific publications XXXX XXXX

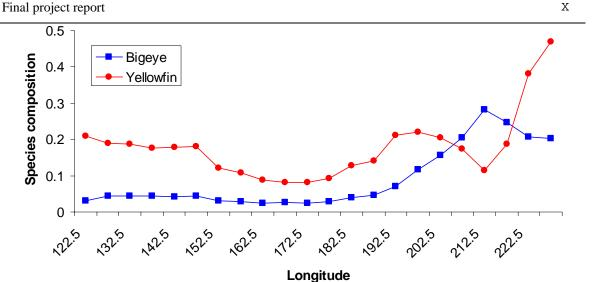


Figure 7. Purse seine associated-set bigeye and yellowfin species composition by five-degree longitudinal bins (expressed on a 360° scale) in the equatorial zone 10°N–10°S, 2000-2006.

3.6.3 Size distribution

From previous tagging projects, we have a good idea of the size range of tuna that will be available to pole-and-line gear. Generally, the tagged fish, particularly bigeye and yellowfin, are from the smaller part of the size range caught by purse seine (Figure 8), and smaller than the smallest sizes caught by longline. This discrepancy is not necessarily a fatal flaw in the experimental design¹⁰. The main implication is analytical – it is essential that any assumption that the tagged fish are representative of commercial catches be avoided in the population dynamics models used to analyse the data. The solution is to use a model that has size- or age-structure (or both) and growth explicitly in the model. When this is done, the model can in essence "correct" for the smaller size-at-release of the tagged fish compared to the size distribution of the commercial catches. That said, it remains desirable for the tagged sample to encompass as many larger fish as possible. This is because the numbers of fish tagged at small size decline with time due to mortality, thus reducing the size of the tagged sample with respect to the larger part of the population. Strategies for tagging larger-sized fish, particularly bigeye and yellowfin, include:

- Tagging at night by jigging on FADs at depths characteristic of larger bigeye and yellowfin;
- Aggregating bigeye and yellowfin to drifting FADs monitored by the tagging vessel; and

¹⁰ It would be more problematic if the fishery caught <u>smaller</u> fish than was encompassed by the tagged sample. In such a case, the tagging data could not provide size-related information on the smaller fish.

■ Tagging in areas known to produce larger bigeye and yellowfin, e.g. the northwestern Coral Sea in October – December.

Capturing fish for tagging by purse seine and longline would in principle provide access to larger-sized fish. However, the experience in the WCPO when these methods have been trialed has been generally negative – the condition of the fish has often deteriorated during the capture process raising concerns about post-tagging survival, and the numbers that can be tagged by these methods per fishing operation is quite limited.

3.6.4 School type

The WCPO purse seine fishery targets tuna in unassociated schools and tuna associated with drifting or anchored FADs and naturally-occurring floating objects. In the EPO, an additional operational type is yellowfin associated with dolphins. It will be important that conventional tag releases be stratified across these school types as much as possible, although, as noted above, higher priority will be given to tagging on FADs and other floating objects due to the greater likelihood of capturing bigeye from these association types.

3.7 Archival tag releases

For archival tag releases, a more even distribution of releases among the three species can be envisaged, because of the much smaller numbers of tags involved and the resulting ability to be selective regarding the individuals to be tagged. The total number of archival tags to be deployed will depend on the available budget, but we have nominated 600 as an achievable target, divided equally across the three species. It is likely that this number of releases will result in approximately 40–60 returns per species, hopefully distributed over a wide range of times at liberty. These numbers, while small, would nevertheless provide much data on vertical habitat utilisation, horizontal movements and the impacts of FAD association on these processes. As with the conventional tag releases, efforts will be made to distribute archival tag releases over areas, sizes and school types. Different models of tags will be used as appropriate for each species and size category. Archival tags will be deployed from both the main pole-and-line tagging vessel and during the central Pacific handline tagging operations.

3.8 Acoustic tag releases

As noted earlier, acoustic tagging offers the opportunity of providing additional depth distribution and geolocation data for tagged fish when they are known to be associated with FADs. This can greatly assist interpretation of subsequently recovered archival tag data through the characterisation of "on FAD" and "off FAD behaviour, and provide multi-species depth information for fish in the same aggregation. Acoustic tagging and FAD monitor deployment will be undertaken from the main pole-and-line tagging vessel and the handline tagging operations in the central Pacific in conjunction with archival tagging. It is planned to double-tag 150 fish (50 per species), captured in association with monitored drifting FADs, with acoustic and archival tags. The positions of the drifting FADs themselves will be monitored remotely from the tagging vessel. The exact design of these experiments will be more fully developed at a later date.

3.9 Tag shedding and double tagging

Double tagging using conventional tags is often undertaken to estimate the rate of tag shedding. Double tagging was undertaken in the RTTP, and the rates of tag loss estimated to be approximately 11% (6–18%) after two years at liberty (Hampton 1997). Approximately 6 of the 11% loss rate was estimated to occur immediately on release. Systematic double tagging using conventional tags is not planned for Phase 2. However, all archival-tagged tuna will also be conventionally tagged; therefore this will provide a check on conventional tag shedding since the probability of the internally-implanted archival tag being shed is effectively zero. While differences in tag-shedding rates among individual taggers was not found to be significant in the RTTP data (Hampton 1997), there was considerable variation in the tagger-specific point estimates. Therefore, a high priority will be given to training new tagging staff, restricting tagging to a minimal number of trained individuals and conducting periodic on-board quality control checks. A statistical analysis based on school-specific tag-return rates will also be developed to compare the performance of different taggers.

3.10 Innovative tagging technologies

While we are not providing budget support for this item, it is intended, to the extent possible, to provide opportunities for researchers to utilise the field programme to undertake research involving innovative tagging technologies (e.g. genetic tagging, PAT tagging of large pelagics) and perhaps other research. Such opportunities will be provided subject to space and accommodation limitations of the vessel(s) and on the condition that it does not compromise or disrupt the key tagging activities.

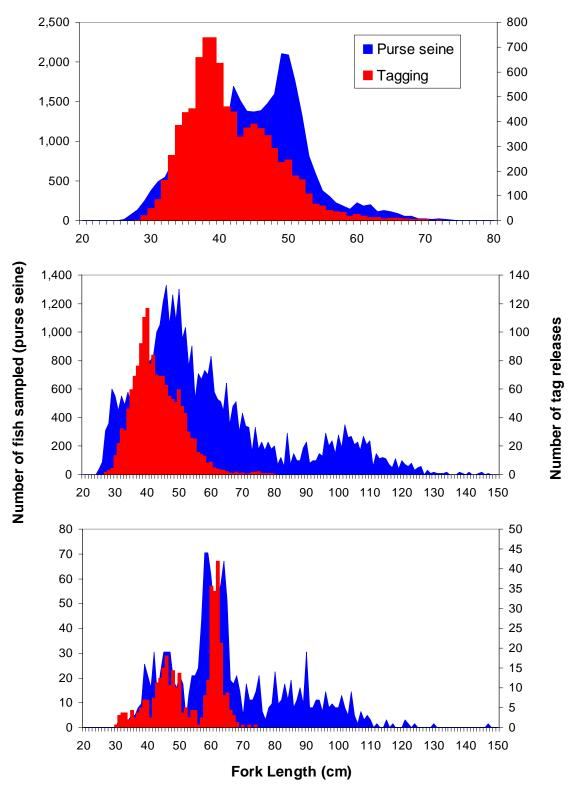


Figure 8. Size composition of tuna releases by species during the PNG Phase 1 tagging in 2006-2007 (red) compared to size composition of purse seine catches during the same period (blue).

4 Tag Recoveries

Conventional and archival tagging projects rely on recaptures by the fishery to provide information. Attention to tag recovery procedures should be a high priority for any large-scale tagging programme. Industry cooperation throughout the range of the fishery is essential in this regard. A number of steps will be taken to ensure high reporting of recaptured tags and the full cooperation of industry and artisanal fishers throughout the very large region where tagged fish might be recovered, i.e. where fish are landed or processed. In most cases, these arrangements have already been initiated to support Phase 1.

4.1 In-country tag-recovery arrangements

Recovery procedures will be established in major tuna landing ports throughout the region and elsewhere, e.g. Thailand, utilising, for the most part, established catch monitoring programmes. Industry briefing, publicity, tag-reward payment and data collection will be focused through individuals identified in each location. A product-flow analysis (Table 4) provides important information regarding the allocation of tag-recovery effort. For the WCPO tuna fishery, Thailand emerges as a particularly important product destination and a likely major tag-recovery location. As part of the PNG Phase 1 tagging, tag-recovery arrangements have been established in Thailand, Philippines, Indonesia, Korea, Japan and in Pacific-Island unloading/transshipment locations.

4.2 Publicity

A publicity campaign will be mounted throughout the region to publicise the project. Publicity will occur via tagging posters in various languages (e.g., Figure 9) distributed to landing ports and processing facilities, announcements in local news media and personal contact of project staff with the fishing industry and local communities. A website will also be established for the purpose of disseminating publicity and information about the project, and also as a means of collecting tag-recovery data (e.g., see http://www.spc.int/tagging).

4.3 Tag rewards

Rewards will be paid to tag finders for the return of tags. For conventional tags, a reward of USD10 per tag return will be paid. For archival tags, a reward of USD 250 for each tag return will be paid. For acoustic transmitting tags, a reward of USD 50 for each tag return will be paid. These differential rewards reflect the value of the hardware and/or of the data accompanying the tag. Assuming that there is complete reporting of the higher value tags, any significant differences in return rates between conventional and electronic tags might be attributable to non-reporting (of conventional tags). This information will be important for subsequent modeling of the tag-return data.

4.4 Tag-reporting rates

The above procedures are all designed to maximise the reporting rate of recaptured tags. However, in any large-scale tagging programme such as this, the reporting rate will never be 100%. Therefore, the reporting rates for the different components of the fishery must

not only be maximised through attractive rewards, publicity, etc, but must also be estimated if unbiased estimates of parameters such as fishing mortality are to be obtained. Several approaches to the estimation of reporting rates, reviewed below, are available.

4.4.1 Tag-seeding experiments

Tag-seeding experiments involve the surreptitious tagging of dead fish on board fishing vessels prior to the commencement of tag detection processes. The return rates of seeded tags are, subject to various conditions, indicative of the reporting rates of similar tags from the regular tagging programme. One of the key requirements of this approach is that seeded tags can be planted in the catch without the knowledge of the crew or others involved in tag detection. Previous work suggests that this will be feasible on purse seiners, which handle large quantities of fish, but not on longliners and other types of operation in which fish are individually handled.

In this project, we expect the majority of tag returns to result from purse seiners; therefore, high priority will be given to conducting tag seeding throughout the course of the project in order to estimate tag-reporting rates. We plan for tag seeding to be undertaken by regional and national observers on purse seine vessels operating throughout the WCPO. These experiments will be designed to provide statistically reliable information on tag reporting for the purse seine component of the fishery throughout the duration of the tagging programme. The analysis of seeded-tag-return rates will be stratified by processing location, which is known to be a major source of variation in reporting rates, and by time. Similar experiments were undertaken during the RTTP (Hampton 1997), providing important information on tag reporting (an overall reporting rate of 0.59 was estimated). Tag seeding has already commenced in support of the PNG project.

4.4.2 "High reward" approach

The "high reward" approach (Pollock et al. 2001), involves a sample of tags having such a high monetary reward that they can be assumed to have a reporting rate of 100%. The ratio of "normal" to "high value" tag-return rates by a particular fishery is then an estimate of the reporting rate of "normal" tags. Archival tags, with a reward of USD 250, might be suitable as a "high reward" tag. For example, in the PNG Phase 1 project to date, the conventional tag-return rate for yellowfin released in 2006 is 19.7% (1,537 returns); the corresponding return rate of archival tags is 32.6% (15 returns). These return rates imply a reporting rate of conventional tags of 60% 11, if the assumptions of the approach are satisfied. The "high reward" approach may therefore provide information on tag reporting rate, particularly in the purse seine fishery where most returns are expected to occur. It is unlikely, however, to provide sufficient numbers of returns in the longline or other fisheries to estimate reporting rates.

4.4.3 Observer approach

In this approach, a known proportion of the catch is monitored by observers, and it is assumed that 100% of tagged fish in the monitored catch are reported. The concept is

¹¹ This computation is provided as an example only, and should not be construed as an actual estimate of tag-reporting rate for the PNG project.

therefore similar to the "high reward" approach. The main requirement is that a statistically meaningful proportion of the total catch is monitored, generating a sufficient number of tag returns. This approach may be suitable for longline if observer coverage was sufficiently high. Currently, observer coverage is <1% and mainly occurs on longliners targeting South Pacific albacore. Observer coverage of the purse seine fleet is higher (~7% overall); however the bulk handling of fish on board purse seiners means that the opportunity for individual fish inspection by observers is limited. Port sampling programmes could provide for individual fish inspection, but the proportion of the total catch sampled (<1%) is too small. One possible application of the approach for longliners is using the extensive Japanese prefectural high school training vessel programme as an "observed" fleet. Seemingly good cooperation has occurred with tag returns from this fleet operating in the North Pacific (Itano, pers. comm.). With more concrete knowledge of the policy on tag reporting of these training vessels, it may be possible to assign a high, if not 100% reporting rate to their activities.

4.4.4 Model-based approach

The model-based approach involves using the tagging data directly in the stock assessment model, with parameters for the reporting rates of the various component fisheries. Population parameters (movement, mortality, growth, etc) of the untagged population are assumed to be shared by the tagged population (see Hampton and Fournier 2003 for details). This is the approach we have taken in using historical tagging data in tuna assessments conducted with MULTIFAN-CL. Information on reporting rates (means and variances) derived from any of the above methods can be provided to the model in the form of Bayesian prior means and variances. If there is no information on tag-reporting rate for a particular component fishery, a uniform prior is specified. Reporting rates are then estimated as model parameters, conditioned on the prior specifications. The tagging data have a negative binomial likelihood function for which overdispersion parameters are estimated. The advantage of this approach is that uncertainty in the reporting rates is propagated through the model and reflected in the variances of the various population parameters or stock status indicators of interest.

While this is a suitable analytical approach for dealing with heterogeneous tag reporting rates, the fact remains that tag returns in a fishery for which there is no independent information on tag reporting rate will not provide much if any information on mortality rates. Of course, if zero tag returns are reported, there is also no information. It is therefore important that cooperation is gained from those fleets for which obtaining independent information on tag reporting is difficult. Longline fleets, which are the only fleets that can potentially provide information on older age classes of bigeye tuna, fall into this category. In previous regional projects, the numbers of tag recaptures reported by longline fleets operating in the Pacific have been much lower than expected. Because of the careful individual handling received by longline-caught fish, it is unlikely that any tags would escape detection by longline crews. It is therefore suspected that some longline fleets either have had a deliberate policy of non-reporting of tag recaptures, or that for some reason longline crews have been unaware of the tagging programmes and did not know what to do with recaptured tags. It will therefore be important that the longline industry be made aware of the tagging programme, its importance in stock assessment and management, and given information on how to report recaptured tags. The support of member Governments of WCPFC and IATTC will be required to convince longline industries to cooperate with the tagging programme.

Table 4. Disposal of purse seine catch by fleet, 2005. Shaded cells are uncertain.

					Del	ivery location	n				
Fleet	Total Catch	Thailand	American Samoa	Japan	Philippines	Korea	NZ	PNG	Indonesia	Chinese Taipei	Total
China	48,660	17,600	30,000								47,600
FSM	27,505	45,200									
Japan	260,818	104,000		156,000							260,000
Kiribati	7,105			7,100							7,100
Korea	209,808	52,400	65,000			90,000					207,400
Marshall Is.	56,164	27,300									
Nether. Antilles		4,600									
NZ	16,438	8,300					8,400				16,700
PNG	220,079	120,000			20,000			60,000	2,000		202,000
Philippines	34,000	60,000			34,000						
Solomon Is.	16,100	15,000									
Chinese Taipei	195,039	144,000	30,000							20,000	194,000
USA	74,287	5,900	68,000								73,900
Vanuatu	73,232	73,000									73,000
Total	1,239,235	677,300	193,000	163,100	54,000	90,000	8,400	60,000	2,000	20,000	1,081,700



Figure 9. A4-sized tagging poster developed for Phase 1. This poster is available in 13 languages.

5 Data processing and analysis

5.1 Processing of tag-release and recapture data

SPC has developed customised database software (using Microsoft Access) for field-based processing of conventional and archival tag-release data, entry of tag-recapture information and the production of a variety of summary reports. This software, enhanced as necessary, will be used in Phase 2. SPC will be happy to provide the software to other agencies for use in sub-regional projects. Customised database software for the storage of archival and acoustic tagging data is under development.

SPC has also experimented with web-based submission of tag-recapture data. This has proved to be quite useful, and further development of this approach is envisaged.

Tag-return data will be routinely cross-checked against other data sources (logsheet, vessel monitoring systems) to verify reported data and estimate missing data.

5.2 Data analysis

Several types of data analyses are envisaged to meet the objectives of the project. Many of these are based on existing models, in particular the MULTIFAN-CL model used routinely in WCPFC stock assessments (Hampton and Fournier 2003), fine-scale spatial models for the analysis of conventional tagging data (Kleiber and Hampton 1994; Sibert et al. 1999; Sibert and Hampton 2003), and new methods that parameterise population dynamics as functions of environmental and biological/physiological relationships (Lehodey et al. 2003; Senina et al. in prep.). It will be instructive to apply these models to both the large conventional tagging data set that is expected to result from both the Phase 1 and Phase 2 projects, and to similar data from previous projects that pre-date the large-scale deployment of anchored and drifting FADs.

Analytical methods for the analysis of archival tag data are relatively new, and are likely to evolve further during the course of this project. Nielsen and Sibert (2007) have developed a new method of light-based geolocation that appears to be superior to the methods supplied by archival tag manufacturers. Other methods have been developed that utilise sea-surface temperatures collected by the archival tags to help determine latitude (Nielsen et al. 2006). Currently, there are initiatives to estimate movement parameters from joint conventional-archival tag data, and to characterise associative behaviour from depth-temperature records. All of these methods will be of benefit to the project in analysing and interpreting the large amount of data that will be generated.

5.3 Design study

A design study will be undertaken to determine the achievability of the conventional-tagging-related objectives subject to certain design parameters and analytical approaches. The objective of the study will be to provide guidance on the number and distribution of tag releases/returns required to achieve the project objectives. The approach will involve simulating tag returns given specified design parameters and simulation model assumptions, and subjecting those simulated data to a selection the key analytical approaches described above. The study will be undertaken during year 1 and its results will be used in the planning of tagging operations in years 2 and 3.

Table 5. Examples of the types of analyses that are envisaged in support of the project objectives.

Objective	Description of analysis	References		
1. To obtain data that will contribute to, and reduce	Direct incorporation of conventional tag release and	Hampton and Fournier (2001)		
uncertainty in, regional tuna stock assessments	recaptures data into regional stock assessment models based on MULTIFAN-CL	http://www.multifan-cl.org		
	Estimate tag-reporting rates for component fisheries using tag-seeding data and other means	Hampton (1997)		
	Estimates of growth rates based on length-increment data from different regions of the WCPO	e.g., Francis (1988)		
2. To obtain information on the rates of movement	Estimates of movement rates and FAD impacts	Sibert et al. (1999)		
and mixing of tuna in the equatorial WCPO, be- tween this region and other adjacent regions of the	from conventional tagging data using TAGEST and SEAPODYM models, including comparisons	Sibert and Hampton (2003)		
Pacific basin, and the impact of FADs on movement at all spatial scales	between RTTP and current data	Kleiber and Hampton (1994)		
	Estimates of geolocation for archival tags using	Nielsen et al. (2006)		
	modern light-based geolocation algorithms, and derivation of spatial habitat utilisation	Nielsen and Sibert (2007)		
	-	Schaefer and Fuller (2002)		
		Schaefer et al. (2007)		
	Estimates of fine-scale horizontal movements and FAD residence times	Dagorn et al. (2006)		
3. To obtain information on species-specific verti-	Derivation of time-at-depth & time-at-temperature	Schaefer and Fuller (2005)		
cal habitat utilisation by tunas in the tropical WCPO, and the impacts of FADs on vertical behaviour	distributions, appropriately stratified by time of day, season, sub-region	Schaefer et al. (2007)		
4. To obtain information on local exploitation rates	Estimation of local stock and fishery dynamics	Lehodey et al. (2003)		
of tuna in various parts of the WCPO	using SEAPODYM models parameterised by fitting to catch, effort, size frequency and tagging data	Senina et al. (in prep.)		

6 Institutional arrangements

The PTTP will be jointly managed by the WCPFC and the IATTC through the PTTP Steering Committee. The proposed Phase 2 project will be planned and implemented under the auspices of the WCPFC, and in particular its Scientific Committee. The Steering Committee will continue to consult on various planning and implementation issues, and will report the progress of the project and of the wider PTTP to the Scientific Committee of the WCPFC and the Working Group on Stock Assessment of the IATTC at their annual sessions during the course of the project.

Day-to-day management and implementation of the Phase 2 project will be vested in the SPC-OFP. SPC-OFP staff and contractors have considerable experience in the implementation of large-scale tagging projects, and have recently completed the successful Phase 1 project in PNG.

The SPC-OFP will cooperate with other national and regional agencies that are undertaking sub-regional tagging projects. In particular, it is envisaged that the IATTC would participate in this project through the conduct of a tagging cruise into the central Pacific region. This tagging cruise is included in the project budget, in view of its importance to the overall project objectives, particularly those having a Pacific-wide context.

Collaborative arrangements will need to be put in place for any sub-regional projects that wish to join the PTTP. Such arrangements will need to cover coordination of tag-release effort, standardisation of methods, tag rewards and tag-return data processing, data management and sharing, and collaborative analysis of data.

7 Budget

The following budget (thousand USD) is proposed for the activities described above. Considerable in-kind support by SPC, IATTC and other agencies in respect of both Phase 2 and sub-regional projects is not included below. Also, the costs of Phase 1 (~USD 1.7 million) are not included although the results of that project will contribute to the PTTP.

Item	Yr 1	Yr 2	Yr 3	Yr 4	Yr 5	Total	Remarks
Tagging vessel operations	1,005	1,969	985	0	0	3,959	Charter costs for principal tagging vessel, handline vessels, EPO baitboat, vessel modifications, bait purchase, vessel communications, crew incentives
Staff costs	556	556	556	204	204	2,076	SPC contracts for project manager, cruise leaders, field technicians, tag recovery officer, data analyst/modeler
Travel	78	138	78	18	9	321	Travel for field work, tag recovery and project management
Equipment	645	490	0	0	0	1,135	Conventional, archival and acoustic tags and related equipment, drifting FADs, FAD monitors, acoustic tag monitors, computer hardware and software, communications equipment, GPS unit, fishing and sampling equipment
Tag recovery	51	80	79	79	50	339	Tag rewards, lotteries, publicity, contract tag recovery agents, fish measuring equipment
Miscellaneous Costs	46	46	40	40	38	210	Shipping, office supplies and equipment, internet charges, printing, administrative support, bank charges
Sub-total project costs	2,380	3,280	1,738	342	301	8,041	
Confirmed contributions	955	914	484	84	0	2,437	SPC EC-funded SCIFISH project, SPC-FFA GEF-funded POFM project, PNG National Fisheries Authority
Additional project costs required	1,425	2,365	1,254	258	301	5,603	
Organisational overhead	214	355	188	39	45	841	SPC charges a 15% overhead on new funding provided by non-members; 7% for contributions by SPC members.
Contingency	119	164	87	17	15	402	A contingency fund at 5% of direct project costs is established to cover unforeseen costs, exchange rate losses, etc.
TOTAL PROJECT BUDGET	2,713	3,799	2,013	398	361	9,284	
TOTAL NEW FUNDING SOUGHT	1,758	2,884	1,529	314	361	6,846	

8 References

- Bills, P.J. and Sibert, J.R. 1997. Design of tag-recapture experiments for estimating yellowfin tuna stock dynamics, mortality, and fishery interactions. SOEST Publication 97-05, JIMAR Contribution 97-313, 80 pp.
- Dagorn L, Holland K.N., Itano D.G. 2006. Behavior of yellowfin (*Thunnus albacares*) and bigeye (*T. obesus*) tuna in a network of fish aggregating devices (FADs). *Mar. Biol.* doi: 10.1007/s00227-006-0511-1.
- Francis, R.I.C.C. 1988. Maximum likelihood estimation of growth and growth variability from tagging data. *NZ J. Mar. Freshw. Res.* 22: 42–51.
- Gunn, J., Hampton, J., Evans, K., Clear, N, Patterson, T., Langley, A., Bigelow, K., Leroy, B., Williams, P., Miyabe, N., Bestley, S., Hartmann, K., and Sibert, J. 2004. Migration and habitat preferences of bigeye tuna, *Thunnus obesus*, on the east coast of Australia a project using archival and conventional tags to determine key uncertainties in the species stock structure, movement dynamics and CPUE trends. CSIRO Marine Research, FRDC Project No. 1999/109.
- Hampton, J. 1997. Estimates of tag-reporting and tag-shedding rates in a large-scale tuna tagging experiment in the western tropical Pacific Ocean. *Fish. Bull. U.S.* 95:68-79.
- Hampton, J., and Fournier, D.A. 2001. A spatially disaggregated, length-based, agestructured population model of yellowfin tuna (*Thunnus albacares*) in the western and central Pacific Ocean. *Marine and Freshwater Research* **52**: 937–963.
- Hampton, J., and J. Gunn. 1998. Exploitation and movements of yellowfin tuna (*Thunnus albacares*) and bigeye tuna (*T. obesus*) tagged in the north-western Coral Sea. *Mar. Freshw. Res.* 49:475-489.
- Kaltongga, B. 1998. Regional Tuna Tagging Project: data summary. Tech. Rep. No. 35, Oceanic Fisheries Programme, Secretariat of the Pacific Community, Noumea, New Caledonia.
- Kearney, R.E. 1983. Assessment of skipjack and baitfish resources in the central and western tropical Pacific Ocean: a summary of the Skipjack Survey and Assessment Programme. South Pacific Commission, Noumea, New Caledonia.
- Kleiber, P., Argue, A.W., and Kearney, R.E. 1987. Assessmenty of Pacific skipjack tuna (*Katsuwonus pelamis*) resources by estimating standing stock and components of population turnover from tagging data. *Can. J. Fish. Aquat. Sci.* 44: 1122–1134.
- Kleiber, P., and J. Hampton. 1994. Modeling effects of FADs and islands on movement of skipjack tuna (*Katsuwonus pelamis*): estimating parameters from tagging data. *Can. J. Fish. Aquat. Sci.* 51:2642–2653.

- Lehodey P., Chai F., and Hampton J. 2003. Modeling climate-related variability of tuna populations from a coupled ocean-biogeochemical-populations dynamics model. *Fish. Oceanogr.* **12**(4): 483–494.
- Nielsen, A., Bigelow, K. A., Musyl, M. K., and Sibert, J. R. 2006. Improving light-based geolocation by including sea surface temperature. Fish. Oceanogr., 15: 314-325.
- Nielsen A, and Sibert, J. R. 2007. State space model for light based tracking of marine animals. *Can. J. Fish. Aquat. Sci.* In press.
- Pollock, K.H., Hoenig, J.M., Hearn, W.S., and Calingaert, B. 2001. Tag reporting rate estimation: 1. An evaluation of the high-reward tagging method. *North Am. J. Fish. Manage*. 21: 521–532.
- Schaefer, K.M., and Fuller, D.W. 2002. Movements, behavior, and habitat selection of bigeye tuna (*Thunnus obesus*) in the eastern equatorial Pacific, ascertained through archival tags. *Fish. Bull.* 100: 765–788.
- Schaefer, K.M., and Fuller, D.W. 2005. Behavior of bigeye (*Thunnus obesus*) and skipjack (*Katsuwonus pelamis*) tunas within aggregations associated with floating objects in the equatorial eastern Pacific. *Mar. Biol.* 146: 781–792.
- Schaefer, K.M., Fuller, D.W., and Block, B.A. 2007. Movements, behavior, and habitat utilization of yellowfin tuna (*Thunnus albacares*) in the northeastern Pacific Ocean, ascertained through archival tag data. *Mar. Biol.* doi: 10.1007/s00227-007-0689-x
- Senina, I, Sibert, J., and Lehodey, P. In prep. Adjoint-based parameter estimation for basin-scale ecosystem-linked population models of large pelagic predators: application to skipjack tuna.
- Sibert, J.R., J. Hampton, D.A. Fournier and P.J. Bills. 1999. An advection-diffusion-reaction model for the estimation of fish movement parameters from tagging data, with application to skipjack tuna (*Katsuwonus pelamis*). *Can. J. Fish. Aquat. Sci.* 56: 925–938.
- Sibert, J.R., and Hampton, J. 2003. Mobility of tropical tuna and the implications for fisheries management. *Mar. Pol.* 27: 87–95.
- Sibert, J., Hampton, J., Kleiber, P., and Maunder, M. 2006. Biomass, size and trophic status of top predators in the Pacific Ocean. *Science* 314: 1773–1776. doi: 10.1126/science.1135347.

Annex 1 Review of Previous Tagging Programmes

The WCPO tuna fishery stretches across more than 20% of earth's circumference and produces over half of the world's internationally marketed tuna. Figure 1 (main text) shows the recent catch distribution of the major species in the WCPO. Tagging programmes in the WCPO have contributed perhaps more than elsewhere to understanding the dynamics of the major global tuna fishery in this area, and to routinely anchor assessments of skipjack, yellowfin and bigeye stocks.

The initial Skipjack Survey and Assessment Programme (SSAP) was carried out from 1977-1981, with main aim of investigating skipjack dynamics throughout the extensive SPC area (see Figure A1). At this time the surface catch, mostly taken by pole-and-line vessels, was around the 400,000 mt level, with a longline fishery taking an additional 200,000 mt of mostly yellowfin tuna.

More specifically, the project was "to provide

- a better understanding of the migrations and stock structure of skipjack, thus determining the degree to which fisheries in different areas exploit the same stock and hence interact with each other
- valuable information on skipjack and baitfish as the basis for further development of these resources within the region, and
- better knowledge of population parameters (growth, mortality etc) of each skipjack stock, this enabling better assessment of each stock and the effect of fishing on them" (SPC, 1975)

The proposal aimed to tag and release 100,000 skipjack tuna over three years throughout the region to meet these objectives. Using two different chartered pole-and-line vessels supplied by Japan and with operational costs funded by various donors (total US\$ 3.8 million), 150,000 tunas (95% skipjack tuna) were ultimately tagged and released over wide area east of 140°E (Figure A1), with an overall recapture rate of around 4.5% ultimately recorded. Baitfish surveys and other biological research activities were also carried out.

Subsequent attrition analyses demonstrated for the first time the very large biomass of skipjack available in the region, and highlighted the potential for considerable increases in the tuna catch, especially of skipjack, at the prevailing low exploitation rates, then estimated at around 4%. These results were in large measure responsible for generating the increased interest in the WCPO tuna stocks by international fleets.

The SSAP work was regarded at the time as ground-breaking, generating new information on skipjack, including movement, mortality and spatial interaction data, and demonstrating the value of large- scale tagging for assessments of highly mobile resources. Indeed, much of the information is still used as an important reference point at that level of exploitation and SSAP tagging data is integrated into current skipjack stock assessments. However, little information was gathered on other tuna species of interest viz. yellowfin, bigeye and albacore tuna.

Through the 1980s, the purse seine fishery expanded rapidly in the equatorial waters of the WCPO, with the total purse seine catch exceeding one million tonnes in 1991. The longline fishery, on the other hand, declined to some extent, with a shift to targetting more valuable and less abundant bigeye tuna.

A second large scale tagging experiment, the Regional Tuna Tagging Project (RTTP) was launched in 1989, with the aim of updating the skipjack assessments, but with greater emphasis on yellowfin and if possible, bigeye assessments. Its specific objectives were

- "to estimate interactions between tuna fisheries in areas where several different fisheries operate concurrently
- to further use the description of tuna movements to predict interactions for projected fishery developments
- to provide estimates for yellowfin tuna population parameters for selected areas of currently intense fisheries
- to provide updated estimates of skipjack tuna population parameters where fishing has increased since 1980
- to provide assessments of the potential for further expansion of tuna fishing in the region"

To achieve these objectives, it was planned to release at least 20,000 fish in each of two years, with emphasis on releases of yellowfin tuna.

A similar approach to the SSAP was adopted, with a Japanese-built pole-and-line vessel chartered from Tuvalu, and supported by funding from the 6th European Development Fund (€3.5 million). The use of the primary vessel was augmented by local pole-and-line vessels in Solomon Islands, Kiribati and Fiji, and as an extension to the project, troll/pole vessels for albacore tagging in the southern part of the WCPO. The main focus remained on tropical tunas, with tagging activity concentrated on the main fishing area for the international fleet (10°N–10°S, 140°E–180° – Figure A1), with extensions for the first time to Philippines, Indonesia and north eastern Australia. Separate in-country projects were carried out in Kiribati, Solomon Islands, Fiji and Philippines.

A total of 98,401 skipjack, 40,075 yellowfin and 8,074 bigeye were tagged, with good success in targeting juvenile yellowfin and juvenile/medium-sized bigeye. Approximately 18,500 recaptures (12.6%) were received, with extensive publicity to cover all possible sources of recoveries; sources of tag loss (slippage, non-reporting) were comprehensively estimated for the first time in these experiments.

Data generated by this highly successful tagging work were applied to tag-based assessments for skipjack and yellowfin tuna. Both species showed moderate levels of exploitation at that time (around 20%), with information on age-specific natural mortality (M), mobility, and spatial structure analysed. Valuable data on the poorly-understood bigeye tuna were obtained for the first time in the region from the experiments. These outcomes were concurrent with the development and evolution of a powerful length-based age-structured model (MULTIFAN-CL) to enable the incorporation of available tagging data routinely into stock assessment analysis.

The separate albacore tagging work in temperate waters was less successful, given the greater difficulty of tagging large numbers of this non-schooling species in good condition. However sufficient data were gathered from all sources to generate preliminary estimates of some basic stock parameters.

Other than the deployment of small numbers of electronic (archival and pop-up satellite) tags, which are now providing much new information at the individual level useful for better understanding habitat utilisation, vulnerability and interpreting catch/effort data, there has been little tagging in the WCPO since 1992.

In response to repeated calls for a new large-scale tuna tagging experiment to be carried out in the WCPO, noting the continuing increase in catch and fishing mortality and the need to reduce uncertainty in existing assessments, the first phase of a third regional project was launched in Papua New Guinea in 2006, utilizing a chartered pole-and-line vessels from Solomon Islands. The PNG EEZ has produced close to 400,000 mt of catch in each of the years 2003, 2004 and 2005, with much of this taken in association with FADs.

The objectives of the Phase 1 PNG Project were:

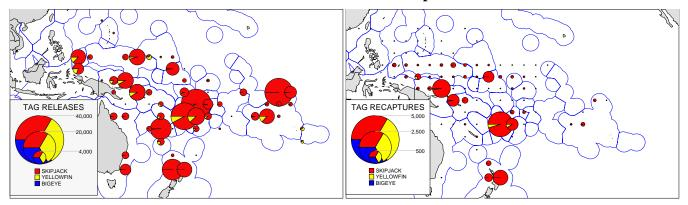
- 1. To obtain information on the large-scale movement of tuna in, and from, the PNG EEZ. This information is important for understanding the relationship of PNG stocks with those of adjacent areas. Movement rates are particularly important for assessing the potential for interaction between fisheries operating in different areas. The comparison of tagged fish movements from the Bismarck Sea that will result from this project with tagged fish movements from the same area in the early 1990s (before extensive anchored FAD deployment) will provide important new information on the meso- to large-scale effects on tuna movement of large anchored FAD arrays.
- 2. To obtain information on current exploitation rates of tuna in the PNG EEZ. Information on local exploitation rates is important for understanding the impact of fishing at the EEZ scale. In particular, it allows estimation of the extent to which current catch levels may reduce the standing stock of tuna and the catch-per-unit-effort of the fisheries, a phenomenon commonly know as "local depletion".
- 3. To obtain information on the dynamics of tuna associations with FADs, in particular species-specific information on residence times, vertical and horizontal movements and FAD interactions. This information is required for a better understanding of the effects of FADs on tuna stocks and their vulnerability to fishing, and for the design of appropriate management measures.
- 4. **To obtain data that will contribute to regional tuna stock assessments.** Conventional tagging data are an important component of tuna stock assessments, providing quasi-fishery-independent information on exploitation rates, natural mortality, movements and other parameters.
- 5. To obtain information on the trophic status of free-swimming schools of tuna, and tunas associated with FADs, other floating objects and seamounts. This information is required for the general understanding of the ecosystem impacts of FADs compared to other types of tuna aggregations.

6. To characterise the variability and extent of catches of by-catch species from purse seine catches in PNG. NFA runs an observer programme with high coverage rates, which offers the opportunity to document by-catch levels and their variability in purse seine sets on anchored FADs and other set types.

During two three-month charter periods, from August to November 2006 and February to May 2007 respectively, the project has seen almost 62,000 tunas tagged and released over a wide area of PNG waters (Figure A1), comprising 40,338 skipjack (65.4%), 20,649 yellowfin (33.4%) and 691 bigeye (1.1%). This was more than twice the nominal release target for yellowfin and skipjack tuna, but with fewer bigeye tuna than the nominal target of 3,000 releases. In line with project objectives, 284 archival tags and 222 sonic tags were deployed. As June 30th 2007, close to 4,700 recaptures had been received (7.6%), mostly with good recapture data, and it appears at this stage that the Phase 1 project will be well placed to achieve most if not all of its primary objectives. Preliminary analysis of the data is expected to commence in early 2008.

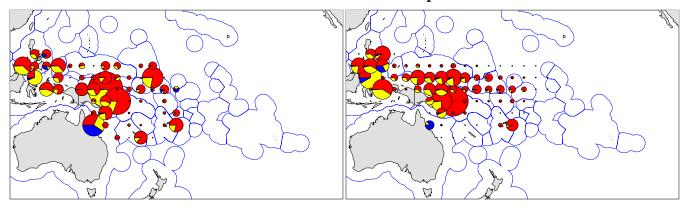
SSAP Releases

SSAP Recaptures



RTTP Releases

RTTP Recaptures



Phase 1 (PNG) Releases

Phase 1 (PNG) Recaptures (at 6 July 2007)

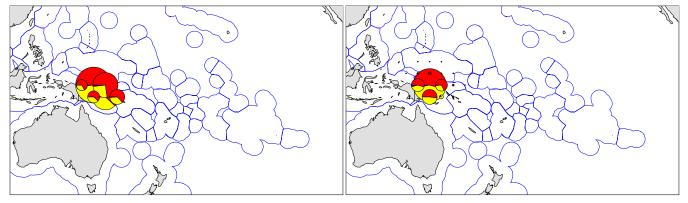


Figure A1. Distribution of tag releases and recaptures by species for previous SPC tagging programmes.